



#### Malaria Situation in Ratanakiri/ Cambodia 2011 – 2012

21 March 2013

Presented by

Hoy Vannara: PMS/Ratanakiri PHD

#### Ratanak Kiri Province - Geographic Location



- Population

in 2012 :180,570

- Surface :11,052 km<sup>2</sup> with density:16/km<sup>2</sup>

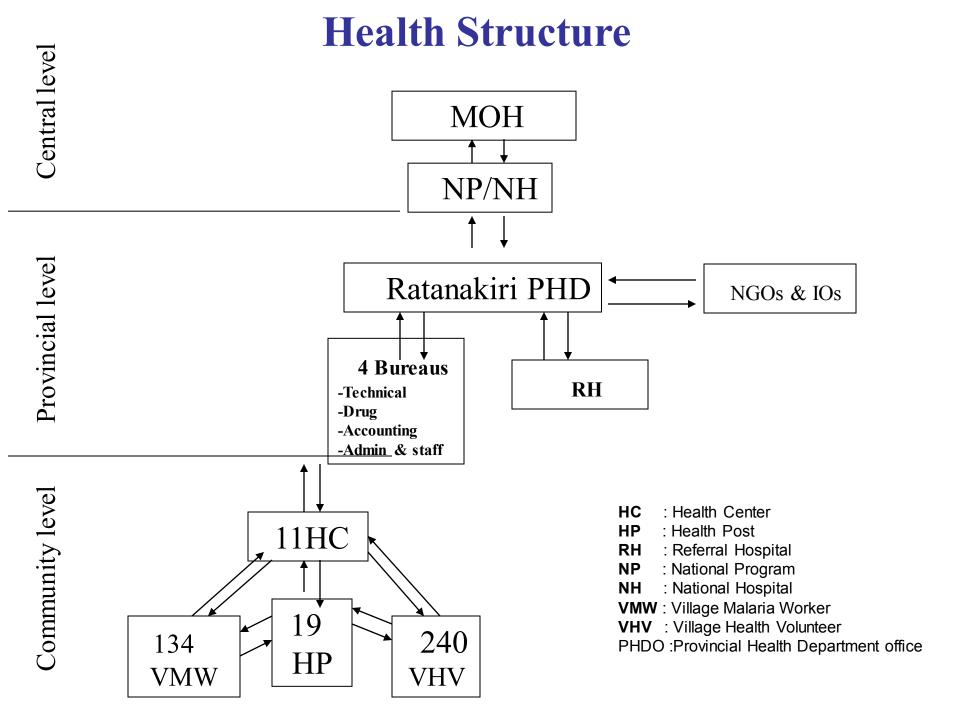
- Ethnic

minorities:85%

- Population at risk with malaria: 90%

- District :09 - Commune:49 - Villages :240 - HC :11

- HC :11 - HP :19 - RH :01 - PHDO :01

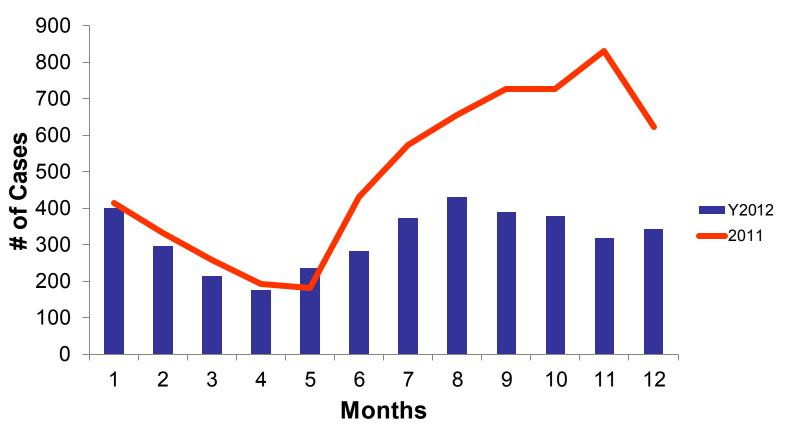


# Incidence Rate & Case Fatality Rate (CFR) of Malaria by Public Health Facilities, Ratanakiri Province, 2011-2012

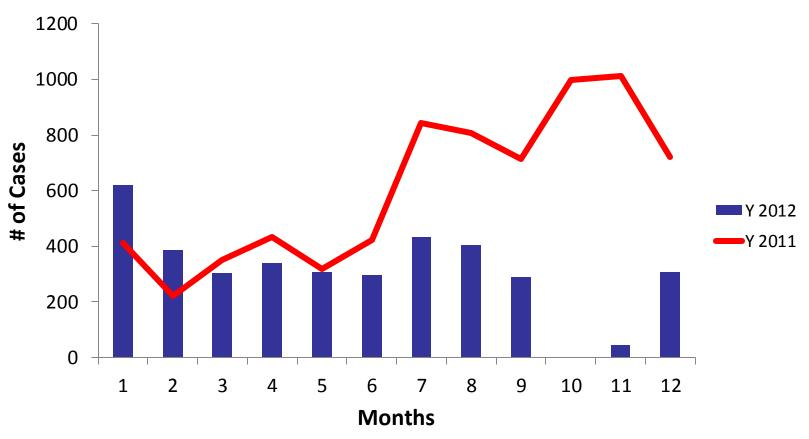
Year	2011	2012
Incidence rate/1,000 Population	35	21
CFR/1,00 Confirmed cases	0.2	0.03
CFR/1,00 Severe cases	2.6	0.7

Data Source: HIS Unit of Ratanakiri PHD

# # of Malaria Confirmed Cases by Month, Public Health Facilities, Rattanakiri Province, 2011 & 2012



#### # of Malaria Confirmed Cases by Month, Village Malaria Workers (VMWs), Rattanakiri Province, 2011 & 2012

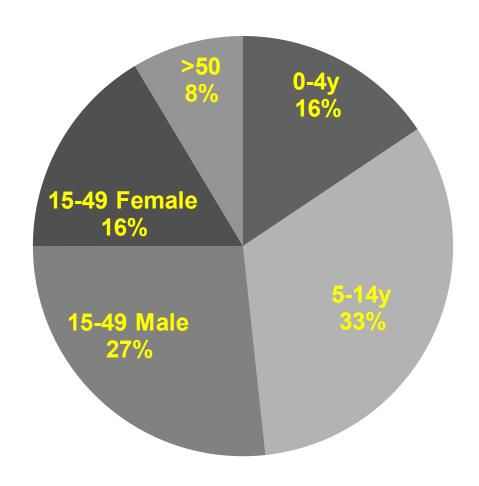


## Proportion of Malaria Species by Slides, Ratanakiri, 2008-2012

Year	PF	PV	Mixed
2008	89%	9%	2%
2009	82%	14%	4%
2010	80%	16%	4%
2011	55%	27%	18%
2012	57%	30%	13%

Data Source: HIS Unit of Ratanakiri PHD

### Percentage of Malaria Confirmed Cases by Age Group, Public Health Facilities, Ratanakiri, 2011



#### Challenges

Lack of Migrant population management;

Inappropriate Use of LLITNs from some villagers;

Lacks of human resources

#### Conclusion

 Malaria incidence per 1,000 population in Ratanakiri decreased significantly from 35 in 2011 to 21 in 2012.

 CFR per 1,00 confirmed malaria cases was less than 0.5% in 2012.

 Proportion of P.V and mixed species increased notably versus PF decreased

## Thank you